



OpenLab Workshop: Federation Architecture and Tools Wednesday 1st February 2012 (18:45) to Friday 3rd February 2012 (14:00) Location and Accommodation

The workshop "Federation Architecture and Tools" will take place in Chateau de Villiers-le-Mahieu: Château de Villiers-le-Mahieu 78770 Villiers le Mahieu

http://www.chateauvilliers.com/en_content/presentation-accueil.php



Participation fee:

The workshop fee (food and lodging included) is 538 € (negotiated rate) per person to be directly paid by each participant to the conference center before Friday 6 January (we will give you all details very soon).

Bus transfer:

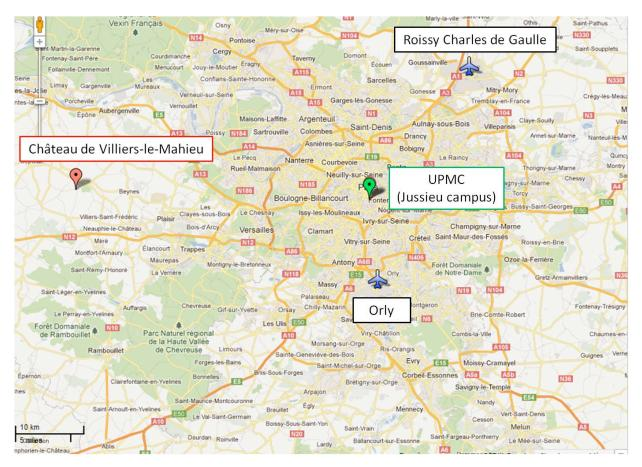
UPMC will organise a bus transfer: **the bus will leave UPMC (4 place Jussieu 75005 Paris) on Wednesday 1st Feb. at 18:45** - and will leave the conference center on Friday at 13:00 (arrival in Paris between 14:00 and 14:30 at "Saint-Michel" RER B station so you can take a RER train to the airports (Orly or Roissy).





➢ By plane

Two mains airports serve the city: **Roisy-Charles de Gaulle (CDG)** airport (23km on north) and **Orly (ORY)** airport (14km on south). They are deserved by public transports but you can also take a taxi or rent a car.



Information services:

http://www.aeroportsdeparis.fr/Adp/en-GB/Passagers/ Orly: +33 (0)1 49 75 15 15 (6:00 am to 11:45 pm) Roissy-Charles de Gaulle: +33 (0)1 48 62 22 80 (24 hours a day) http://www.easycdg.com/pages/indexpag.html

Rental cars

Major companies are represented at the airports. More information and on-line reservations on: <u>http://www.aeroportsdeparis.fr/Adp/en-</u> <u>GB/Passagers/NosServices/LocationVoitures/ParisCDG/LocationVoiture.htm</u>





• Taxi

Main companies and number phone for
reservation

Alpha Taxis	+ 33 (0)1 45 85 85 85
Les taxis Bleus	+ 33 (0)8 91 70 10 10
Taxis G7	+ 33 (0)1 47 39 47 39
Taxi	+ 33 (0)1 42 70 00 42

Taxi stations

Roissy-Charles de Gaulle Terminal 1, exit 20 Terminal 2A & 2C, exit 6 Terminal 2B & 2D, exit 7 Terminal 2E & 2F, exit 1

<u>Orly</u> Paris-Orly Sud, exit M Paris-Orly Ouest, exit I

Public transportation

The two airports are well served by public transportation. Depending on your destination, you can take a shuttle, RER Regional Train or bus.

More information at: http://www.ratp.info/touristes/index.php?langue=en&rub=decouvrir&cat=aeroports&page=presentation

Orly: <u>http://www.aeroportsdeparis.fr/Adp/en-</u> GB/Passagers/Arrivees/QuitterAeroport/EnTransportEnCommun/

Roissy-Charles de Gaulle: http://www.easycdg.com/pages/cdg_airport_accesspag.html

> Itinerary from Roissy-Charles de Gaulle to UPMC (around 50 minutes)

Take the **RER B** at station "Aéroport Charles de Gaulle 1" (terminal 1 and T3) or "Aéroport Charles de Gaulle 2 – TGV" (terminal 2 and F), in direction of "Massy Palaiseau", "Robinson" or "St Rémy les Chevreuses". Stop at "**Saint-Michel Notre-Dame**" station. Then, take the **metro 10** in direction of "Gare d'Austerlitz". Stop at "**Jussieu**" station and walk to the UPMC premises.

> Itinerary from Orly to UPMC (around 50 minutes)

Take the **Orlyval** and descend at terminus "**Antony**". Then, take the **RER B** in direction of "Aéroport Charles de Gaulle" or "Mitry-Claye" and stop at "**Saint-Michel Notre-Dame**". Then, take the **metro 10** in direction of "Gare d'Austerlitz" Stop at "**Jussieu**" station and walk to the UPMC premises.

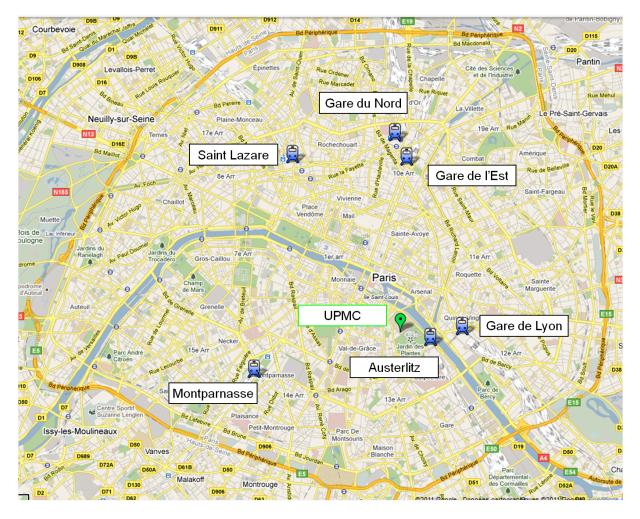




➢ By train

There are six main railway stations in Paris. All offer international connections and all are served by metros and buses.

More information on http://www.tgv-europe.com/index.html







Public transportation in Paris

Information telephone center: +33 8 92 69 32 46

In Paris, you can take metro, bus, RER (train) and tramway.

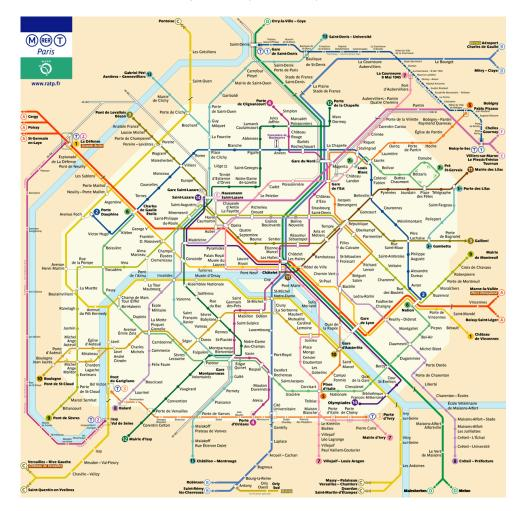
You absolutely need a ticket to travel in public transportation. It is called T+ ticket and enables the customers to travel on the whole of the metro, the RER within Paris, the RATP buses in Paris and the suburbs (except for lines with special fares, as shuttles from airports). You can also make connections on the metro and the RER within Paris and bus/bus or bus/tram



connections. After validating it every time you board a bus or tram, you have an hour and a half between the first validation and the last validation to make one or more connections.

You can buy just a ticket $(1,70 \in)$ or a carnet (10 tickets – $12,50 \in)$ from the tickets machines of the metro and RER stations, from the sales windows in certain bus terminuses, from shops approved by the RATP (mainly tobacconists) and from tickets machines in the stations.

For optimize your run, you could make your itinerary entering place of your departure and address of your destination at: <u>http://www.ratp.info/touristes/index.php?langue=en&rub=reperer&cat=itineraires</u>



More information, metro and buses maps... at http://www.ratp.fr